

CONNECTICI RESOURC **RECOVER** AUTHORIT MAXIM ROAD RAILROAD CROSSING TRACK AND SIGNAL REPAIRS

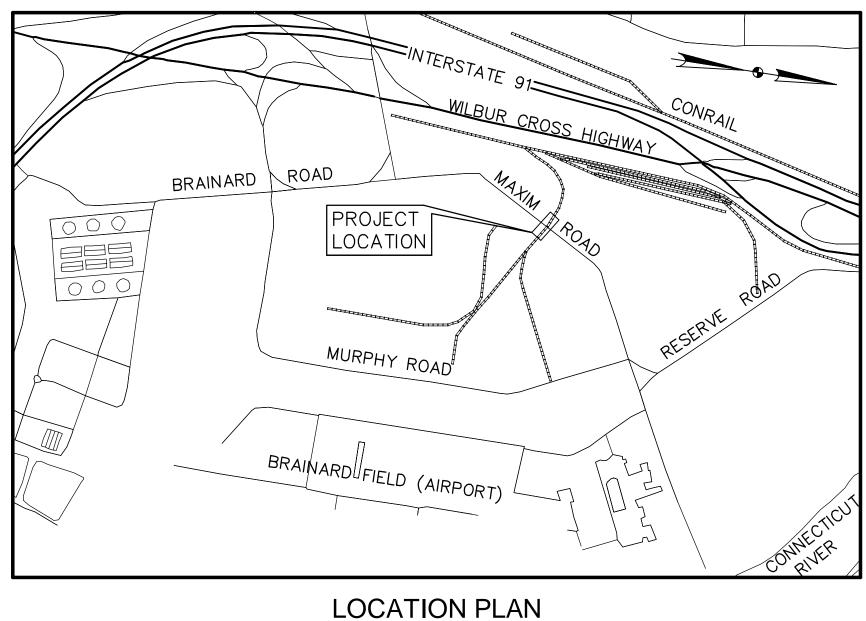
MAXIM ROAD HARTFORD, CONNECTICUT CRRA CONTRACT NO. 080121

APRIL, 2010



ROCKY HILL, CT. 06067 1-(860)-529-8882

URS PROJECT NO. 36938181



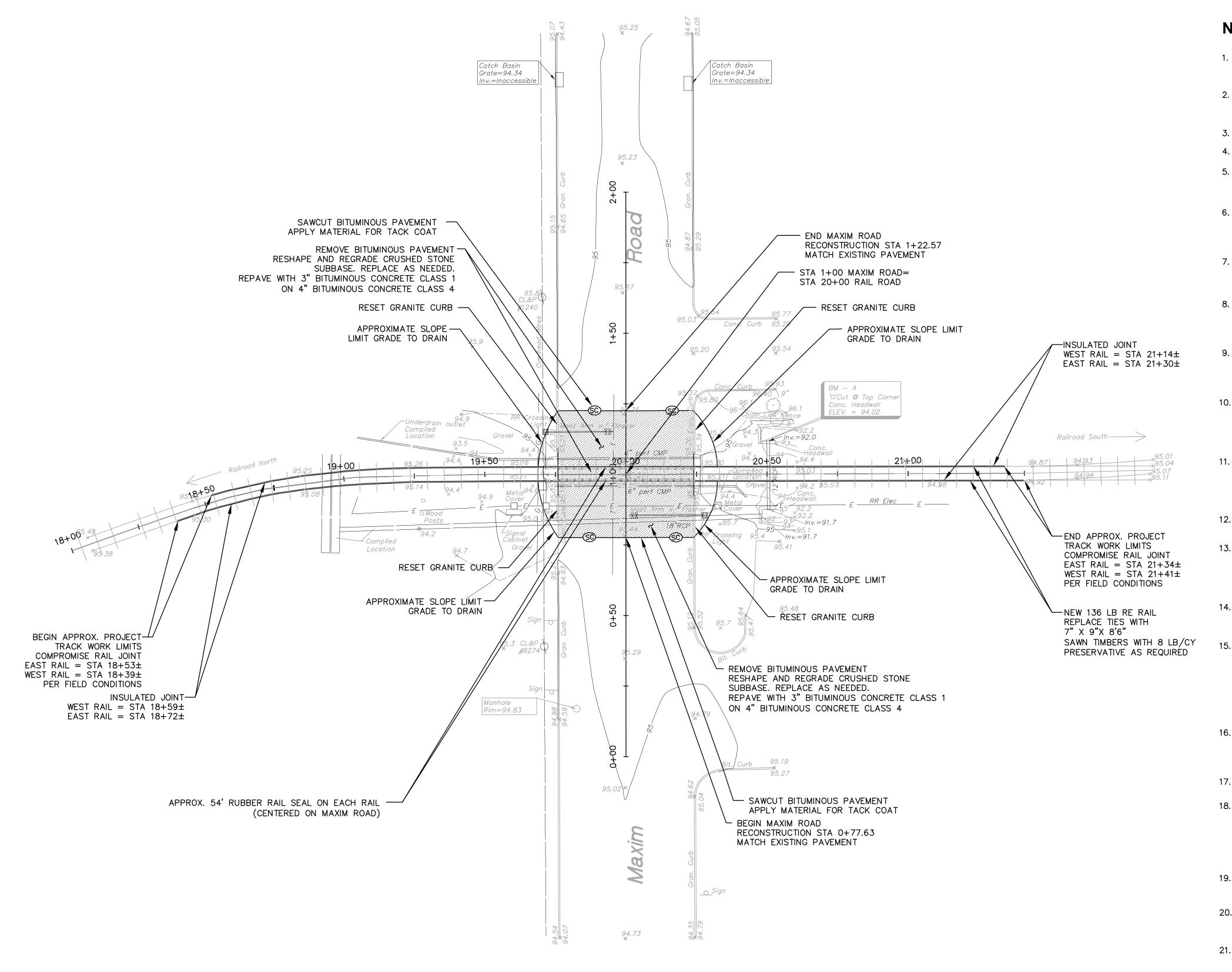
NOT TO SCALE

Y		

LIST OF DRAWINGS

- COVER SHEET
- SITE PLAN
- PROFILES
- TYPICAL CROSS SECTIONS C-3.0

T-001





10	Т	ES

- CONTRACTOR SHALL VERIFY EXISTING FIELD CONDITIONS PRIOR TO COMMENCING WORK.
- NOTIFY ENGINEER OF ANY DISCREPANCIES BETWEEN EXISTING CONDITION AND CONTRACT DOCUMENTS.
- 2. EXISTING SURFACE CONDITION IS FROM MAP ENTITLED "TOPOGRAPHIC SURVEY RAILROAD CROSSING, MAXIM ROAD, HARTFORD, CONNECTICUT" BY URS CORPORATION AES DATED OCTOBER 2009.
- 3. DIRECTIONS OF NORTH SHOWN AS APPROXIMATE.
- 4. ELEVATIONS REFER TO THE DATUM AS ESTABLISHED BY THE PLAN IN NOTE 4.
- 5. REFERENCE IS MADE TO A PLAN ENTITLED "MAXIM ROAD CROSSING RENEWAL PLAN AND PROFILE ", BY A.J. BELLIVEAU RAILROAD CONSTRUCTION CO. INC., DATED 10/95, REVISED 2/96.
- 6. LOCATION OF UTILITIES SHOWN ON THIS SHEET, WITH THE EXCEPTION OF OVERHEAD UTILITIES, HAVE BEEN COMPILED FROM A PLAN ENTITLED "MAXIM ROAD CROSSING RENEWAL PLAN AND PROFILE BY A.J. BELLIVEAU RAILROAD CONSTRUCTION CO. INC, DATED 10/95, REVISED 2/96.
- 7. CONTRACTOR SHALL REQUEST MARK OUT OF UTILITY LOCATION FROM CALL BEFORE YOU DIG (1-800-922-4455) AT LEAST 48 HOURS PRIOR TO ANY EXCAVATION OPERATION.
- AREAS OUTSIDE THE WORK LIMIT LINE DISTURBED BY CONSTRUCTION SHALL BE RETURNED TO THEIR ORIGINAL CONDITION OR BETTER AND SHALL BE GRADED TO MEET PROPOSED CONSTRUCTION. COST FOR THIS WORK SHALL BE BOURNE BY THE CONTRACTOR.
- THE CONTRACTOR SHALL PROCURE ALL THE NECESSARY PERMITS AND LICENSES AT THE TIME REQUIRED, PAY ALL CHARGES AND FEES, AND GIVE NOTICES NECESSARY AND DUE IN CONNECTION WITH THE LAWFUL EXECUTION OF THE WORK AT NO ADDITIONAL COST TO THE OWNER.
- 10. EXCAVATION OF ANY TYPE SHALL BE ACCOMPLISHED IN SUCH A MANNER THAT UNDERGROUND UTILITIES OR STRUCTURES ARE NOT DAMAGED. IT SHALL BE THE CONTRACTOR'S SOLE RESPONSIBILITY FOR ANY DAMAGE INCURRED DURING EXCAVATION OPERATIONS. ALL EXCAVATION SHALL BE IN CONFORMANCE WITH THE LATEST OSHA REQUIREMENTS.
- 11. ALL UTILITY BOXES, FRAMES, GRATES, ETC. AFFECTED BY THE CONSTRUCTION ACTIVITIES, SHALL BE RESET/RECONSTRUCTED TO THE PROPER GRADE. ALL COST RELATED TO SUCH WORK SHALL BE CONSIDERED TO BE INCLUDED IN THE PRICE BID.
- 12. THE RAILROAD WORK UNDER THIS PROJECT SHALL BE DONE AS SHOWN ON THE PLANS AND IN CONFORMANCE TO THE TECHNICAL SPECIFICATIONS.
- 13. THE STANDARD SPECIFICATIONS (FOR SITE WORK) SHALL MEAN THE STATE OF CONNECTICUT, DEPARTMENT OF TRANSPORTATION, STANDARD SPECIFICATIONS FOR ROADS, BRIDGES, AND INCIDENTAL CONSTRUCTION, FORM 816 2004, INCLUDING ALL SUPPLEMENTS THERETO. THESE SPECIFICATIONS ARE AVAILABLE FOR VIEWING ON THE CDOT WEBSITE WWW.CT.GOV/DOT/SITE UNDER THE "PUBLICATIONS" TAB.
- 14. LOCATION AND ELEVATION OF ALL UNDERGROUND UTILITIES INSTALLED OR FOUND DURING CONSTRUCTION SHALL BE INDICATED BY THE CONTRACTOR ON RECORD DRAWINGS, MEASURED FROM PERMANENT SURFACE FEATURES.
- 15. THE EXISTING UTILITIES WILL BE IN CONTINUOUS OPERATION DURING THE EXECUTION OF THE WORK. THE CONTRACTOR SHALL COORDINATE HIS ACTIVITIES TO MINIMIZE DISRUPTIONS TO THE UTILITIES. THE CONTRACTOR SHALL COORDINATE ALL WORK AND WORK PROCEDURES WITH THE REQUIREMENTS OF THE LOCAL AUTHORITIES. BEFORE ANY WORK PROCEEDS. NOTIFY THE OWNER'S REPRESENTATIVE OF THE PROPOSED SCHEDULE. DISRUPTION OF UTILITY OPERATIONS SHALL BE MINIMAL AND THE SAFETY OF EMPLOYEES AND THE PUBLIC SHALL BE MAINTAINED.
- 16. A THREE DAY ROAD CLOSURE (SATURDAY, SUNDAY & MONDAY) WILL BE ALLOWED. THE CONTRACTOR SHALL SCHEDULE HIS WORK SO THAT WORK WITHIN MAXIM ROAD WILL BE COMPLETED AND THE ROADWAY OPEN TO NORMAL TRAFFIC OPERATION WITHIN THE ALLOWABLE CLOSURE PERIOD.
- 17. THE CONTRACTOR SHALL PERFORM ALL OPERATIONS OF DEMOLITION AND REMOVAL AS MAY BE REQUIRED FOR HIS WORK.
- 18. THE CONTRACTOR SHALL COMPLETE ALL WORK SO THAT ANY MATERIALS WHICH ARE TO REMAIN IN PLACE OR WHICH ARE TO REMAIN THE PROPERTY OF THE OWNER. WILL NOT BE DAMAGED. IF THE CONTRACTOR DAMAGES ANY MATERIALS WHICH ARE TO REMAIN, OR WHICH ARE TO REMAIN THE PROPERTY OF THE OWNER, THE DAMAGED MATERIALS SHALL BE REPLACED TO THE SATISFACTION OF THE OWNER'S REPRESENTATIVE AT THE EXPENSE OF THE CONTRACTOR.
- 19. NO MATERIAL SHALL BE STORED ON SITE UNLESS THE PROPOSED STORAGE LOCATION IS APPROVED BY THE OWNER'S REPRESENTATIVE.
- 20. AFTER THE CONSTRUCTION HAS BEEN COMPLETED, THE CONTRACTOR SHALL REMOVE ALL EXCESS MATERIAL, DEBRIS, ETC. AND RESTORE OR REPAIR ANY DAMAGE TO LANDSCAPING AS DIRECTED BY THE OWNER'S REPRESENTATIVE.
- 21. ALL PROPOSED WORK MAY BE VARIED IN THE FIELD BY THE OWNER'S REPRESENTATIVE TO MEET EXISTING CONDITIONS.
- 22. REMOVE EXISTING RAIL AND TIES WITHIN THE PROJECT LIMITS. MATERIAL REMOVED SHALL BE DISPOSED OFF SITE AT THE EXPENSE OF THE CONTRACTOR.

GRAPHIC SCALE					
HORIZONTAL SCALE IN FEET					
20	10	0		20	

5 R	00 ENTEI	ORATION AES RPRISE DRIVE LL, CT. 06067					
SET OF BY NATU OTHER T CONNEC	THE INFORMATION CONTAINED IN THIS SET OF DOCUMENTS IS PROPRIETARY BY NATURE. ANY USE, DISCLOSURE OTHER THAN THAT WHICH RELATES TO CONNECTICUT RESOURCES RECOVERY AUTHORITY IS STRICTLY PROHIBITED.						
REVISIONS							
	NUMBER DATE REMARKS						
1	11/20/09	CRRA REVIEW					

CONNECTICUT

RESOURCES

AUTHORITY

TEL. NO. (860)-757-7700 FAX. NO. (860)-757-7743

RECOVERY

MAXIM ROAD CROSSING RECONSTRUCTION

HARTFORD, CT.

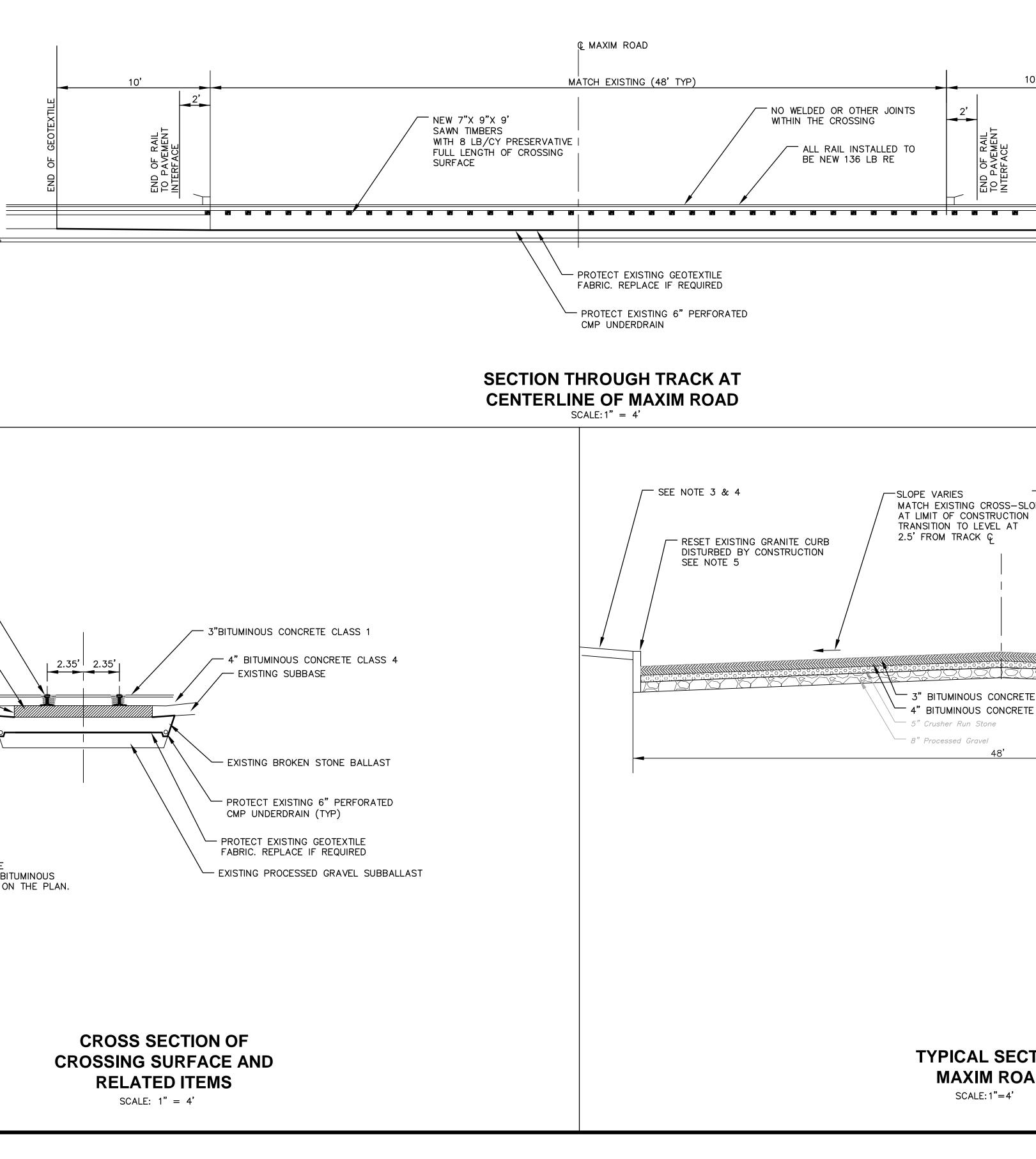
PROJECT NO: 36938181 BNS DRAWN BY: GRN CHECKED BY: 11/02/09 DATE: 1" = 20' SCALE:

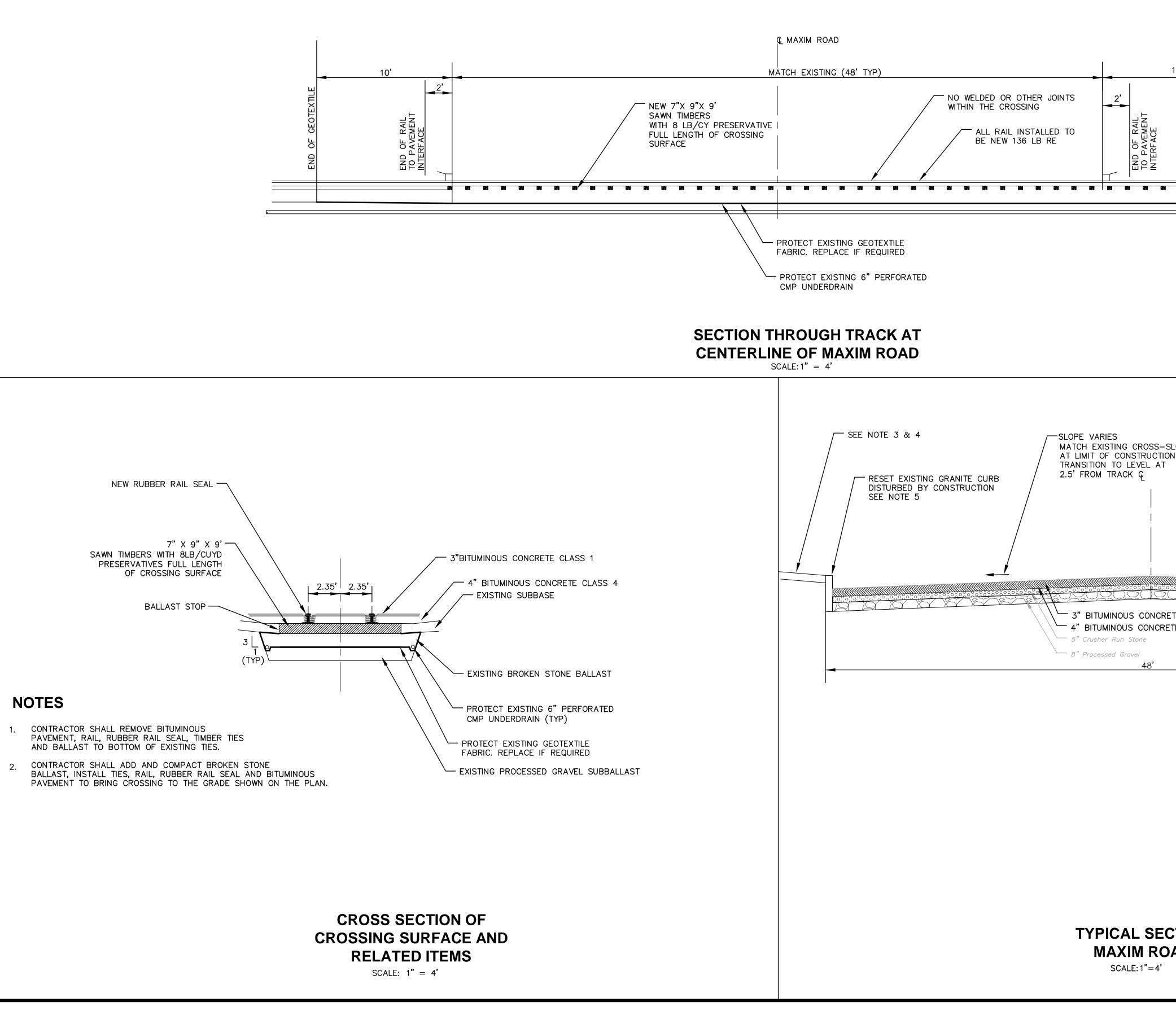
SITE PLAN

C-1.0

				BEGIN MAXIM ROA RECONSTRUCTION STA 0+77.63	ST RAIL ST RAIL END MAXIM ROAD END MAXIM ROAD STA 1+22.57				
				20	≥ ⊔ /	DAD © STA 20+00			
95								-	95
				Existing 18" RCP Depth unknown	Depth unknown	Existing Grade			
			62.3	44	22 22 22 22 22 22 22 22 22 22	5.27			
90			6	36	16 6 6	б			90
					Existing SNET				
					└── Existing Gas Depth and size unknown				
 85		0+	-00	0+50	1+00	1+50	2+00		85
				PROFILE ALC MAXIM ROA					
	AIL AIL							AL AL VAL	
	SURFAC WEST R VG							SURFACING BEAST RAIL EAST RAIL ING	
	ACK SURFAC SACK SURFAC SNING 53± WEST R 53± EAST R EXISTING					DAD © STA 20+00= ROAD STA 1+00=		ACK SURFACI IGNING H 41± WEST F + 34± EAST F EXISTING EXISTING	
	SURFAC WEST R NG RAC		PROPOSED TOP OF RAIL			DAD © STA 20+00= ROAD STA 1+00=		CK SURFACI NING 41± WEST F 34± EAST F XISTING XISTING	
95	EGIN IRACK SURFAC ND ALIGNING TA 18+53± EAST R ATCH EXISTING		PROPOSED TOP OF RAIL					ACK SURFACI IGNING H 41± WEST F + 34± EAST F EXISTING EXISTING	95
95	BEGIN TRACK SURFAC AND ALIGNING STA 18+53± EAST R MATCH EXISTING				T OF MAXIM ROAD			END TRACK SURFACI AND ALIGNING STA 21+41± WEST F STA 21+34± EAST F MATCH EXISTING MATCH EXISTING	
95	BEGIN TRACK SURFAC AND ALIGNING STA 18+53± EAST R MATCH EXISTING							END TRACK SURFACI AND ALIGNING STA 21+41± WEST F STA 21+34± EAST F MATCH EXISTING MATCH EXISTING	
95	BEGIN TRACK SURFAC AND ALIGNING STA 18+53± EAST R MATCH EXISTING				T OF MAXIM ROAD			END TRACK SURFACI AND ALIGNING STA 21+41± WEST F STA 21+34± EAST F MATCH EXISTING MATCH EXISTING	
95	BEGIN TRACK SURFAC AND ALIGNING STA 18+53± EAST R MATCH EXISTING				T OF MAXIM ROAD			END TRACK SURFACI AND ALIGNING STA 21+41± WEST F STA 21+34± EAST F MATCH EXISTING MATCH EXISTING	
95	BEGIN TRACK SURFAC AND ALIGNING STA 18+53± EAST R MATCH EXISTING			MAXIM ROA	RAILRO MAXIM IT OF MAXIM ROAD isting 18' RCP kisting 6' CMP			END TRACK SURFACI AND ALIGNING STA 21+41± WEST F STA 21+34± EAST F MATCH EXISTING MATCH EXISTING	
95	BEGIN TRACK SURFAC AND ALIGNING STA 18+53± EAST R MATCH EXISTING		Existing Top of Rail	MAXIM ROA	RAILRO MAXIM IT OF MAXIM ROAD Isting 18' RCP kisting 6' CMP Existing SNET Depth and size unit Electric nd size unknown	Known	96.06 97	END TRACK SURFACI AND ALIGNING STA 21+41± WEST F STA 21+34± EAST F MATCH EXISTING MATCH EXISTING	
95	BEGIN IRACK SURFAC AND ALIGNING STA 18+53± EAST R MATCH EXISTING		Existing Top of Rail	MAXIM ROA	RAILRO MAXIM IT OF MAXIM ROAD Isting 18' RCP kisting 6' CMP Existing SNET Depth and size unit Electric nd size unknown	Known		END TRACK SURFACI AND ALIGNING STA 21+41± WEST F STA 21+34± EAST F MATCH EXISTING MATCH EXISTING	
95	BEGIN IRACK SURFAC AND ALIGNING STA 18+53± EAST R MATCH EXISTING		Existing Top of Rail	MAXIM ROA	RAILRO MAXIM IT OF MAXIM ROAD Isting 18' RCP kisting 6' CMP Existing SNET Depth and size unit Electric nd size unknown	Known		END TRACK SURFACI AND ALIGNING STA 21+41± WEST F STA 21+34± EAST F MATCH EXISTING MATCH EXISTING	
95	BEGIN IRACK SURFAC AND ALIGNING STA 18+53± EAST R MATCH EXISTING	32.22 32.22	Existing Top of Rail	MAXIM ROA	RAILRO MAXIM IT OF MAXIM ROAD Isting 18' RCP kisting 6' CMP Existing SNET Depth and size unit Electric nd size unknown	Known	21+00	END TRACK SURFACI AND ALIGNING STA 21+41± WEST F STA 21+34± EAST F MATCH EXISTING MATCH EXISTING	

	95		CONNECTICUT RESOURCES RECOVERY AUTHORITY TEL. NO. (860)-757-7700 FAX. NO. (860)-757-7743
	90		TURSS UNS COMPONATION AES 500 ENTERPRISE DRIVE ROCKY HILL, CT. 06067 1-(860)-529-8882
)	85		
SURFACING G WEST RAIL EAST RAIL EAST RAIL		HORIZONTAL: 20 10 0 20 SCALE IN FEET VERTICAL: 2 1 0 2	THE INFORMATION CONTAINED IN THIS SET OF DOCUMENTS IS PROPRIETARY BY NATURE. ANY USE, DISCLOSURE OTHER THAN THAT WHICH RELATES TO CONNECTICUT RESOURCES RECOVERY AUTHORITY IS STRICTLY PROHIBITED.
END TRACK SURFAD AND ALIGNING STA 21+34± EAST MATCH EXISTING	95		1 1/20/09 CRRA REVIEW MAXIM ROAD CROSSING RECONSTRUCTION
94.96 94.87 94.87	90		HARTFORD, CT. PROJECT NO: 36938181 DRAWN BY: BNS CHECKED BY: GRN DATE: 11/02/09
00	85	GRAPHIC SCALES SCALE IN FEET HORIZONTAL: 20 10 0 20 SCALE IN FEET	SCALE AS NOTED
		HORIZONTAL:	C-2.0





NOTE WELDED 136 RE RAIL TO EXTEND A MINIMUM OF 2 INSULATED JOINTS ON BOTH SIDES OF CROSSING

	CONNECTICUT RESOURCES RECOVERY AUTHORITY TEL. NO. (860)-757-7700 FAX. NO. (860)-757-7743
20' PAST	
	URS CORPORATION AES 500 ENTERPRISE DRIVE ROCKY HILL, CT. 06067 1-(860)-529-8882
	THE INFORMATION CONTAINED IN THIS SET OF DOCUMENTS IS PROPRIETARY BY NATURE. ANY USE, DISCLOSURE OTHER THAN THAT WHICH RELATES TO CONNECTICUT RESOURCES RECOVERY AUTHORITY IS STRICTLY PROHIBITED.
GRANITE CURB DISTURBED BY CONSTRUCTION	1 1/20/09 CRRA REVIEW MAXIM ROAD CROSSING RECONSTRUCTION
	HARTFORD, CT. PROJECT NO: 36938181
NOTES 1. REMOVE BITUMINOUS MATERIAL FROM PORTION OF MAXIM ROAD SHOWN ON	DRAWN BY: BNS
PLANS. 2. RESHAPE AND REGRADE CRUSHER RUN STONE LAYER TO ACCEPT NEW	CHECKED BY: GRN
BITUMINOUS PAVEMENT. 3. BACKFILL BEHIND RESET CURB WITH TOP SOIL AND FERTILIZE, SEED AND MULCH OR WITH CRUSHED STONE TO MATCH EXISTING.	DATE: 11/02/09
4. GRADE AREAS BEYOND CURB TO DRAIN.	SCALE: AS NOTED
5. GRANITE CURB SHALL HAVE 6" REVEAL TO WITHIN 12 FT OF THE TRACK AND TAPER TO 0" REVEAL 6 FT FROM TRACK.	TYPICAL CROSS SECTIONS
TION ND	C-3.0